Parking Survey

Planning application 14/00709/FUL 21 Westrow Gardens, Southampton, SO15 2LZ

Performed by Dr. Shabana Qaiyoom (applicant)

A change of use from C3 to mixed C3/C4 use is proposed for 21 Westrow Gardens, Southampton, SO15 2LZ.

A parking survey has been undertaken at the suggestion of the planning office.


Scope of survey: Westrow Gardens, Westrow Road and a portion of Northlands Road (from Archers Road end to Marshall Square roundabout).

The count was taken on Wednesday 2nd July 2014 between 20:30 and 21.15 hrs.

<u>Dropped kerbs</u> – these have not been included in the count of available on-street parking spaces. <u>Disabled bays</u> – these have not been included in the count of available on-street parking spaces. <u>Parking restrictions</u> – double yellow lines have not been included in the count of available on-street parking spaces. Single yellow lines exist on all of the above roads restricting parking between 8am and 6pm Mon – Sat.

<u>Results</u> are shown in the table below. A map and photographs are included to support this survey.

Street name	Total Number of on-street parking spaces	Number of cars parked on street 2/7/2014, 20.30 – 21.15	Parking stress 2/7/2014
Westrow Road	34	14	42%
Westrow Gardens	22	0	0%
Northlands Road	104 (Archers Rd to Marshall Sq roundabout)	37	36%



Westrow Gardens





Westrow Road









Northlands Road










Westrow Gardens - House number and number of cars parked in drives.


House number	Number of cars on drive
5	2
6	2
7	2
8	1
9	2 in a row
10	2
11	1
12	1
13	1
14	1
15	1 in side alley
15a	2
16	2
17	2 in a row
18	2
19	2
20	1
21	0
22	1 in alley
23	2 in a row
24	0
25	1

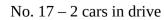


No. 12 – 4 cars in drive



No. 16 – 3 cars in drive







No. 18 – 2 Cars in drive